

Government of India Ministry of Earth Sciences India Meteorological Department

> Press Release Date: 04<sup>th</sup> December, 2023 Time of Issue: 1300 hours IST

Subject: The Severe Cyclonic Storm "MICHAUNG" is likely to cross South Andhra Pradesh coast between Nellore and Machilipatnam, close to Bapatla during forenoon of 5<sup>th</sup> December with maximum sustained wind speed of 90-100 kmph gusting to 110 kmph.

# Realized weather during past 24 hours till 0830 hours IST of today: (Refer Annexure I)

# Severe Cyclonic Storm "MICHAUNG" over Westcentral & adjoining Southwest Bay of Bengal off south Andhra Pradesh and adjoining north Tamil Nadu coasts (graphics in Annexure II)

- Yesterday's **Cyclonic Storm "MICHAUNG"** (pronounced as MIGJAUM) moved northwestwards and **intensified into a Severe Cyclonic Storm** and lay centered at 0830 hours IST of 4<sup>th</sup> December, 2023 over Westcentral & adjoining Southwest Bay of Bengal off south Andhra Pradesh and adjoining north Tamil Nadu coasts near Latitude 13.3°N and Longitude 81.0°E, about 90 km east-northeast of Chennai, 170 km southeast of Nellore, 200 km northeast of Puducherry, 300 km south-southeast of Bapatla and 320 km south of Machilipatnam.
- It is likely to intensify gradually and move nearly northwards almost parallel & close to south Andhra Pradesh coast and cross South Andhra Pradesh coast between Nellore and Machilipatnam, close to Bapatla during forenoon of 5<sup>th</sup> December as a Severe Cyclonic Storm with maximum sustained wind speed of 90-100 kmph gusting to 110 kmph.

# Warnings in association with the above Cyclonic Storm:

# (i) Rainfall Warning (graphics enclosed in Annexure III):

- North Coastal Tamil Nadu & Puducherry: Light to moderate rainfall at most places with heavy to very heavy rainfall at a few places with isolated extremely heavy falls is very likely on 4<sup>th</sup> and isolated heavy rainfall on 5<sup>th</sup> December and decrease thereafter.
- **Coastal Andhra Pradesh:** Light to moderate rainfall at most places and heavy to very heavy rainfall at a few places with extremely heavy falls at isolated places over coastal Andhra Pradesh & Yanam on 4<sup>th</sup> & 5<sup>th</sup> December. **Exceptionally heavy rainfall** at one or two places is also likely over south coastal Andhra Pradesh on 4<sup>th</sup> and over north coastal and adjoining south coastal Andhra Pradesh on 5<sup>th</sup> December. Isolated heavy rainfall is likely over north coastal Andhra Pradesh on 6<sup>th</sup> December.
- **Rayalaseema:** Light to moderate rainfall at many places with isolated heavy to extremely heavy falls is very likely on 4<sup>th</sup> and isolated heavy rainfall on 5<sup>th</sup> December and decrease thereafter.
- **Telangana:** Light to moderate rainfall at few places with isolated heavy rainfall is likely on 4<sup>th</sup>. It is likely to increase becoming light to moderate rainfall at most places with isolated heavy to extremely heavy rainfall over the same region on 5<sup>th</sup> December.
- **Odisha:** Light to moderate rainfall at most places with isolated heavy rainfall is likely over south Coastal and adjoining south Interior Odisha during 4<sup>th</sup> & 6<sup>th</sup> with isolated heavy to very heavy rainfall over the same region on 5<sup>th</sup> December.

### (ii) Wind warning:

# • Southwest Bay of Bengal along & off north Tamil Nadu-Puducherry Coasts:

**Gale wind** speed reaching **85-95 kmph gusting to 105 kmph** is prevailing around the center. It is likely to continue for next 6 hours and gradually decrease thereafter.

The Gale wind speed reaching **60-70 kmph gusting to 80 kmph** is prevailing along and off north Tamilnadu coast (Chennai and to its north). It is likely to continue during next 6 hours and gradually decrease thereafter.

#### • Westcentral Bay of Bengal and along & off south Andhra Pradesh Coast:

**Gale wind** speed reaching **85-95 kmph gusting to 105 kmph is** prevailing over westcentral Bay of Bengal. It is likely to gradually increase becoming **90-100 kmph gusting to 110 kmph** from 4<sup>th</sup> afternoon and **95-105 kmph gusting to 115 kmph** from 4<sup>th</sup> mid night till 5<sup>th</sup> December morning. It would become **90-100 kmph gusting to 110 kmph** from morning of 5<sup>th</sup> till noon of 5<sup>th</sup> and further gradually decrease thereafter.

**Gale wind** speed reaching **60-70 kmph gusting to 80 kmph is** prevailing along and off Nellore district & **50-60 kmph gusting to 70 kmph** along and off remaining districts of south Andhra Pradesh coast. It is likely to gradually increase becoming **90-100 kmph gusting to 110 kmph** from 4<sup>th</sup> December evening to 5<sup>th</sup> December noon.

#### • Along & off north Andhra Pradesh Coast:

**Squally wind** speed reaching **45-55 kmph gusting to 75 kmph** likely from 4<sup>th</sup> December evening, likely to gradually increase **becoming 55-65 kmph gusting to 75 kmph** from 5<sup>th</sup> December morning for subsequent 24 hours. It would gradually decrease thereafter.

#### • Along & off Odisha Coast:

**Squally wind** speed reaching **35-45 kmph gusting to 55 kmph** likely from 4<sup>th</sup> December evening, likely to gradually increase becoming **40-50 kmph gusting to 60 kmph** from 5<sup>th</sup> December evening for subsequent 12 hours. It would gradually decrease thereafter.

#### (iii) Sea Condition:

#### • Southwest Bay of Bengal and along & off north Tamil Nadu-Puducherry Coasts:

**High sea condition** is prevailing and likely to continue till 4<sup>th</sup> December evening and likely to become high to very rough from 4<sup>th</sup> December night and very rough to rough thereafter till 5<sup>th</sup> December morning. It is likely to improve thereafter gradually.

#### • Westcentral Bay of Bengal and along & off south Andhra Pradesh Coast:

**High to very high sea condition** is prevailing over the region. It is likely to continue till 5th December noon. It is likely to improve thereafter gradually becoming high to very rough from 5<sup>th</sup> evening and very rough to rough from 6<sup>th</sup> morning for subsequent 12 hours.

#### • Along & off North Andhra Pradesh Coast:

**Rough to Very Rough to sea condition** is likely on 4<sup>th</sup> December, very rough to high on 5<sup>th</sup> and very rough to rough on 6<sup>th</sup> December.

#### • Along & off Odisha Coast:

Rough to Very Rough to sea condition is likely from 4<sup>th</sup> December evening till 6<sup>th</sup> December morning.

# (iv) Fishermen Warning (graphics attached in Annexure IV):

Fishermen are advised not to venture into:

- Southwest Bay of Bengal and along & off North Tamil Nadu-Puducherry Coasts till 5<sup>th</sup> December.
- Westcentral Bay of Bengal and along & off Andhra Pradesh Coast till 6<sup>th</sup> December.
- Northwest Bay of Bengal and along & off Odisha coast till 6<sup>th</sup> December.

# (v) Storm Surge (Graphics enclosed):

Storm surge of about 1-1.5 meter above astronomical tide likely to inundate south Coastal Andhra Pradesh districts at the time of landfall.

(vi) Damage Expected over coastal districts of South Andhra Pradesh (Nellore, Tirupati Prakasam, Bapatla, Guntur, Krishna and West Godavari) and adjoining coastal districts of North Tamil Nadu-Puducherry:

- Major damage to thatched houses/ huts. Roof tops may blow off. Unattached metal sheets may fly.
- Possibilities of damage to vulnerable structure.
- Breaking of tree branches, uprooting of large avenue trees. Major damage to banana and papaya trees. Large dead limbs blown from trees.
- Minor damage to power and communication lines due to breaking of branches and uprooting of trees.
- Major damage to Kutcha and minor damage to Pucca roads due to heavy rain.
- Damage to paddy crops, horticultural crops and orchards.
- Sea water inundation in low lying areas after erosion of Kutcha embankments
- Inundation of low lying areas in coastal districts due to heavy rainfall and flash flood
- Localized Flooding of roads and closure of underpasses mainly in urban areas of the above region.
- Occasional reduction in visibility due to heavy rainfall.
- Disruption of traffic due to water logging and squally winds
- Localized Landslides/Mudslides
- It may lead to riverine flooding in some river catchments (for riverine flooding please visit Web page of CWC)

# (vii) Action Suggested for coastal districts of South Andhra Pradesh and adjoining coastal districts of North Tamil Nadu-Puducherry:

- Total suspension of fishing operations.
- Surface transport and shipping operations need to be regulated
- Onshore & Offshore operation need to be regulated as per guidelines
- Coastal hutment dwellers to be in safer places.
- People in affected areas to remain indoors.
- Avoid going to areas that face the water logging problems often.
- Avoid staying in vulnerable structure.

# Agromet advisories for Tamil Nadu, Andhra Pradesh, Telangana and Odisha in view of Cyclonic Storm "MICHAUNG" (Based on the IBF and advisories issued by different AMFUs and DAMUs)

- Postpone harvesting of matured rice, late sown kharif groundnut and chilli in Andhra Pradesh; rice and finger millet in Odisha and picking of matured cotton bolls in Andhra Pradesh, Odisha and Telangana.
- Keep already harvested produce of crops in safer places or cover the harvested produce in the fields with tarpaulin/polythene sheets.
- Make necessary arrangements for adequate drainage in crop fields to avoid water logging.
- Postpone sowing of Bengal gram in Andhra Pradesh; rabi groundnut in Rayalaseema and sunflower, green gram and maize in Telangana.
- Provide mechanical support to young fruit plants and staking in vegetables to avoid lodging.

# Other Weather Systems and associated Forecast & Warnings during next 5 days: (graphics in Annexure III)

- Light to moderate rainfall at isolated places accompanied with thunderstorm & lightning very likely over Himachal Pradesh, Uttarakhand and Uttar Pradesh on 04<sup>th</sup> December; and at a few places over Vidarbha and Chhattisgarh on 05<sup>th</sup> & 06<sup>th</sup> December.
- **Dense fog** during morning hours very likely in isolated pockets over Punjab, Haryana & Chandigarh, West Uttar Pradesh, East Rajasthan on 05<sup>th</sup> December.


For more details kindly refer: <u>https://mausam.imd.gov.in/responsive/all\_india\_forcast\_bulletin.php</u> and <u>https://mausam.imd.gov.in/responsive/cycloneinformation.php</u>

#### **Annexure I**

#### Realized weather during past 24 hours till 0830 hours IST of today (04.12.2023):

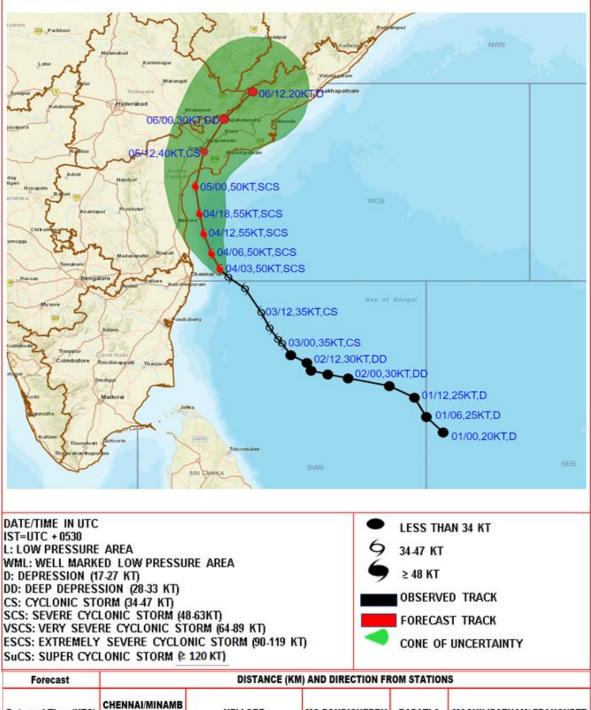
- Heavy to very heavy rainfall at a few places with isolated extremely heavy rainfall reported over north Tamil Nadu and isolated heavy to very heavy rainfall reported over Rayalaseema and Coastal Andhra Pradesh.
- Significant Rainfall Amount: TAMILNADU, PUDUCHERRY & KARAIKAL: Zone 14 Perungudi (dist Chennai) 29, Avadi (dist Tiruvallur) 28, Alandur (dist Chennai), Chennai (AP) (dist Chennai) 25 each, Zone 13 Adyar (dist Chennai), Meenambakkam AWS (dist Chennai), Zone 12 Meenambakkam (dist Chennai), Chennai (N) (dist Chennai), Puzhal ARG (dist Tiruvallur), Cholavaram (dist Tiruvallur) 23 each, Mahabalipuram (dist Chengalpattu), MGR Nagar (dist Chennai), Zone 10 Kodambakkam (dist Chennai), CD Hospital Tondiarpet (dist Chennai) 22 each, Zone 11 Valasaravakkam (dist Chennai), Zone 15 Sholinganallur (dist Chennai), DGP Office (dist Chennai), NIOT Pallikaranai ARG (dist Chennai), Chennai (N) AWS (dist Chennai), Anna University (dist Chennai), Ponneri (dist Tiruvallur) 21 each, Zone 03 Puzhal (dist Chennai), Perambur (dist Chennai), Zone 09 Ice House (dist Chennai), Red Hills (dist Tiruvallur) 20 each, Ayanavaram Taluk Office (dist Chennai), Taramani ARG (dist Chennai), Satyabama Uty ARG (dist Kancheepuram), Anna Nagar (dist Chennai), VIT\_Chennai AWS (dist Chengalpattu) 19 each, Chennai Collector Office (dist Chennai), Sholinganallur (dist Chennai), Zone 09 Teynampet (dist Chennai), Zone 08 Malar Colony (dist Chennai), Ambattur (dist Chennai), Anna University ARG (dist Chennai), Valasaravakkam (dist Chennai), Good Will School Villivakkam ARG (dist Tiruvallur), YMCA Nandnam ARG (dist Chennai), KVK Kattukuppam AWS (dist Kancheepuram), Thamaraipakkam (dist Tiruvallur), Kodambakkam (dist Chennai) 18 each, Gummidipoondi (dist Tiruvallur), Tambaram (dist Chengalpattu), Ambathur-2 (dist Chennai), Kelambakkam (dist Chengalpattu) 17 each, Zone 06 T.V.K Nagar (dist Chennai), Zone 04 Tondiarpet (dist Chennai), Chembarapakkam\_Rev (dist Kancheepuram), Teynampet (dist Chennai), Tiruvallur (dist Tiruvallur), Zone 01 Kathivakkam (dist Chennai), Thiru-Vi-Ka Nagar (dist Chennai), Zone 03 Madhavaram (dist Chennai) 16 each, Uthukottai (dist Tiruvallur), Zone 08 Anna Nagar (dist Chennai), Sholinganallur (dist Chennai), Tirur KVK AWS (dist Tiruvallur), Zone 06 D65 Kolathur (dist Chennai), Tondairpet (dist Chennai), Zone 14 U41 Perungudi (dist Chennai), Ennore AWS (dist Chennai) 15 each, Zone 07 Ambattur (dist Chennai), Zone 13 Adyar Eco Park (dist Chennai), Zone 05 GCC (dist Chennai), Poonamallee (dist Tiruvallur), Thirukalukundram (dist Chengalpattu), Zone 12 Alandhur (dist Chennai), Koratur (dist Tiruvallur) 14 each, Sriperumbudur (dist Kancheepuram), Thirupporur (dist Chengalpattu), Zone 02 Manali (dist Chennai), Zone U39 Adyar (dist Chennai), Chembarabakkam CMWSSB (dist Kancheepuram) 13 each, Zone D156 Mugalivakkam (dist Chennai), Kundrathur (dist Kancheepuram), Chengalpattu (dist Chengalpattu), Zone 15 Uthandi (dist Chennai), Royapuram (dist Chennai), Zone 07 U18 D81 Vanagaram (dist Chennai) 12 each, Zone 05 Royapuram (dist Chennai), Zone U32 Maduravoyal (dist Chennai) 11 each, Poondi (dist Tiruvallur), Tiruttani (dist Tiruvallur) 10 each, Thiruvottiyur (dist Chennai), Maduranthagam (dist Chengalpattu), Thiruvalangadu (dist Tiruvallur), Kancheepuram (dist Kancheepuram), Uthiramerur (dist Kancheepuram), Cheyyur (dist Chengalpattu) 9 each, Walajabad (dist Kancheepuram), Minnal (dist Ranipet), Arakonam (dist Ranipet), Marakkanam (dist Villupuram) 8 each, Zone 01 Thiruvottiyur (dist Chennai) 7 each
- \* COASTAL ANDHRA PRADESH : Nellore (dist Spsr Nellore) 19
- RAYLASEEMA: Sullurpeta (dist Tirupati) 20, Tada (dist Tirupati) 19, Gudur (dist Tirupati) 14, Srikalahasti (dist Tirupati) 13, Thottambedu (dist Tirupati) 13, Satyavedu (dist Tirupati) 13, Nagari (dist Chittoor) 12, Tirupati Aero (dist Tirupati) 7

#### **Annexure II**

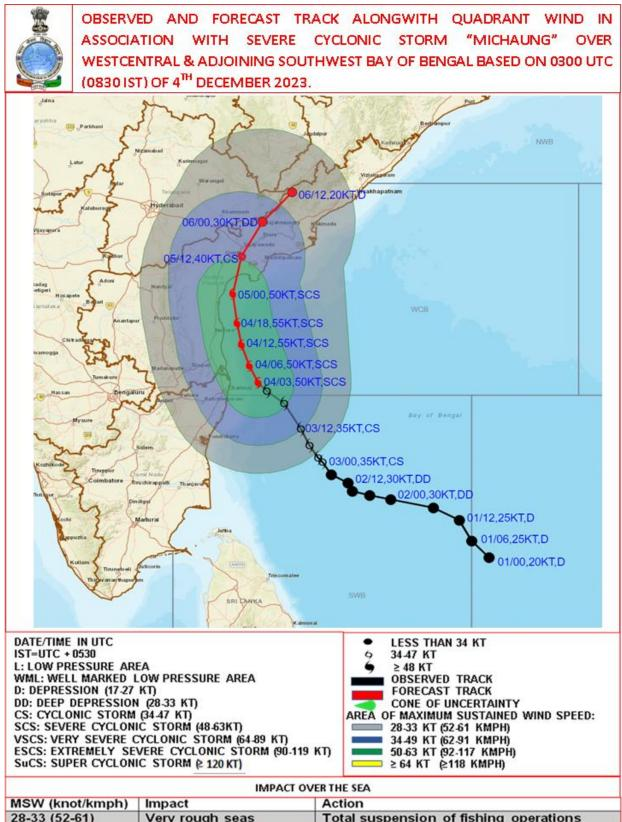




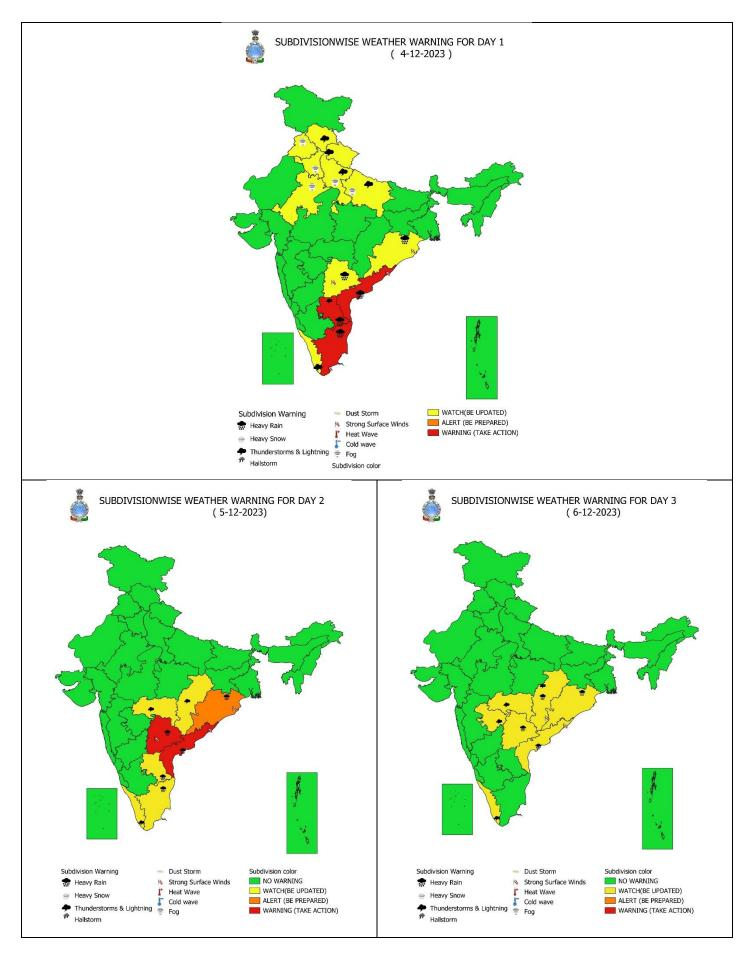
OBSERVED AND FORECAST TRACK ALONGWITH CONE OF UNCERTAINITY IN ASSOCIATION WITH SEVERE CYCLONIC STORM "MICHAUNG" OVER WESTCENTRAL & ADJOINING SOUTHWEST BAY OF BENGAL BASED ON 0300 UTC (0830 IST) OF 4<sup>TH</sup> DECEMBER 2023.

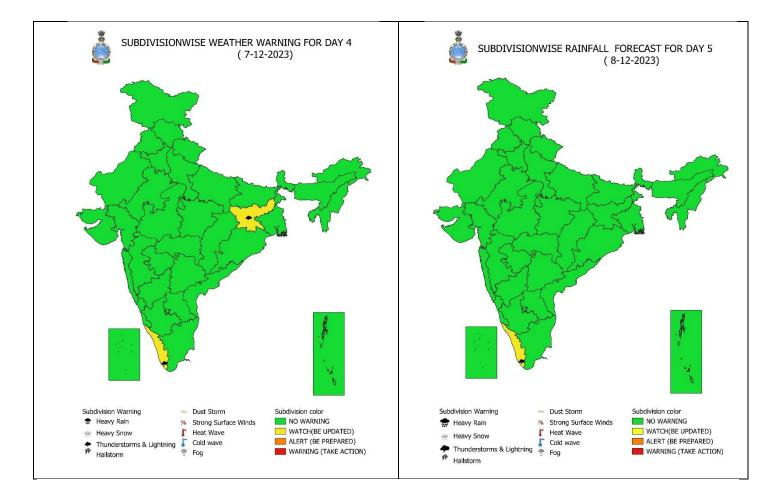


Date and Time (UTC)	CHENNAI/MINAMB AKKAM	NELLORE	MO PONDICHERRY	BAPATLA	MACHILIPATNAM/ FRANCHPET
04.12.23/0300	100, ENE	160, SE	200, NE	290, SSE	320, S
05.12.23/0000	270, N	120, NNE	390, N	60, S	110, SW
06.12.23/0000	470, NNE	320, NNE	590, NNE	150, NNE	110, N

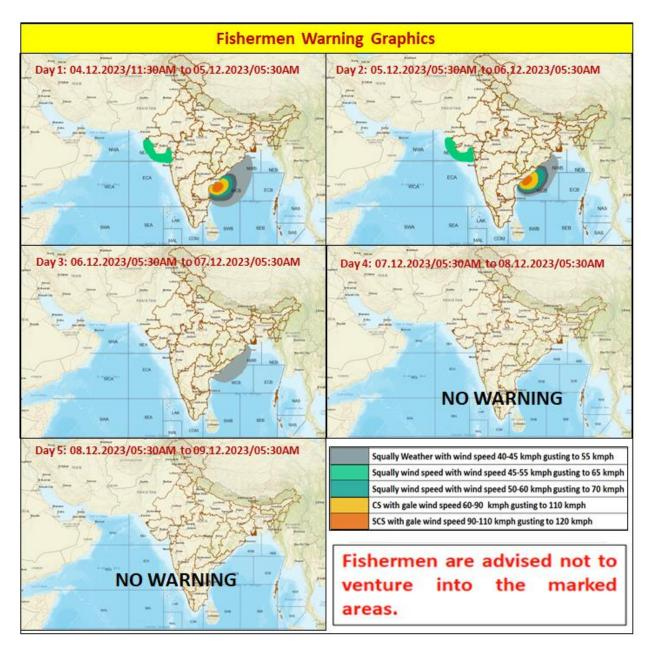


MSW (knot/kmph)	Impact	Action
28-33 (52-61)	Very rough seas	Total suspension of fishing operations
34-49 (62-91)	High to very high seas	Total suspension of fishing operations
50-63 (92-117)	Very high seas	Total suspension of fishing operations
≥ 64 (≥118)	Phenomenal	Total suspension of fishing operations

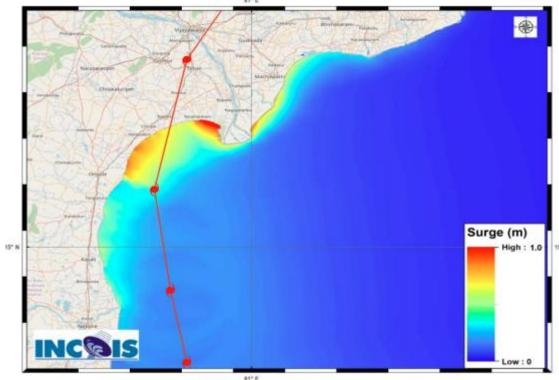




#### **Annexure IV**



Storm Surge Warning Graphics based on Forecast Track



#### STORM SURGE HEIGHT INFORMATION:

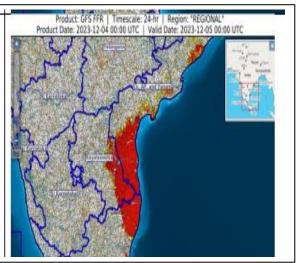
\* The below listed surge heights are over and above astronomical tide.

MANDAL/TALUK	DISTRICT	STATE/UNION TERRITORY	NEARESTPLACE OF HABITATION	STORM SURGE (m)	EXPECTED INUNDATION EXTENT (km)
Repalle	Guntur	Andhra Pradesh	Repalle	0.4-1.0	Upto 0.25
Avanigadda	Krishna	Andhra Pradesh	Ramakrishnapuram	0.3-0.8	Upto 0.20
Machilipatnam	Krishna	Andhra Pradesh	Perupalem	0.2-0.8	Upto 0.15
Chirala	Prakasam	Andhra Pradesh	Kotha Peta(Rural)	0.4-0.6	Upto 0.12
Kovvur	Nellore	Andhra Pradesh	Isakapalle	0.3-0.5	Nill
Ongole	Prakasam	Andhra Pradesh	Kanuparthi	0.2-0.5	Upto 0.13
Sullurpeta	Nellore	Andhra Pradesh	Pudilayadoruvu	0.2-0.6	Upto 0.18

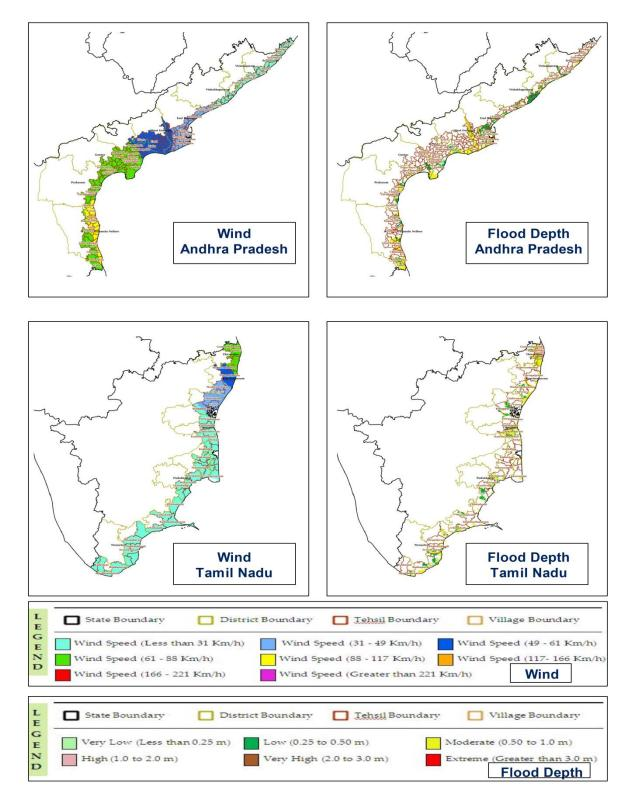
# Flash Flood Guidance

# 24 hours Outlook for the Flash Flood Risk (FFR) till 0530 IST of 05-12-2023 :

Moderate to High flash flood risk likely over few watersheds & neighbourhoods of Coastal AP & Yanam and adjoining part of Rayalaseema Met Sub-divisions during next 24 hours.



Hazard Map with Severe Cyclonic Storm MICHAUNG over Westcentral & adjoining Southwest Bay of Bengal off south Andhra Pradesh and adjoining north Tamil Nadu coasts



# Legends:

- ◆ Heavy Rain: 64.5 to 115.5 mm; Very Heavy Rain: 115.6 to 204.4 mm; Extremely Heavy Rain: >204.4 mm.
- ✤ Obsy: Observatory; AWS: Automatic Weather Station; dist: District: NH: National Highway; KVK: Krishi Vigyan Kendra; DVC: Damodar Valley Corporation
- \* Region wise classification of meteorological Sub-Divisions:
  - Northwest India: Western Himalayan Region (Jammu-Kashmir-Ladakh-Gilgit-Baltistan-Muzaffarabad, Himachal Pradesh and Uttarakhand); Punjab, Haryana-Chandigarh-Delhi; West Uttar Pradesh, East Uttar Pradesh, West Rajasthan and East Rajasthan.
  - Central India: West Madhya Pradesh, East Madhya Pradesh, Vidarbha and Chhattisgarh.
  - **East India:** Bihar, Jharkhand, Sub-Himalaya West Bengal & Sikkim; Gangetic West Bengal, Odisha and Andaman & Nicobar Islands.
  - Northeast India: Arunachal Pradesh, Assam & Meghalaya and Nagaland, Manipur, Mizoram & Tripura.
  - West India: Gujarat Region, Saurashtra & Kutch, Konkan & Goa, Madhya Maharashtra and Marathwada.
  - South India: Coastal Andhra Pradesh & Yanam, Telangana, Rayalaseema, Coastal Karnataka, North Interior Karnataka, South Interior Karnataka, Kerala & Mahe, Tamil Nadu, Puducherry & Karaikal and Lakshadweep.

